This management discussion and analysis of financial position and results of operations ("MD&A") is prepared as of March 25, 2024 and should be read in conjunction with the audited financial statements for the year ended November 30, 2023 of Power Metals Corp. ("Power Metals" or the "Company") with the related notes thereto. All dollar amounts included therein and in the following MD&A are expressed in Canadian dollars except where noted. Readers may also want to refer to the November 30, 2022 audited financial statements and the accompanying notes.

## **Forward looking statements**

Certain statements contained in this document constitute forward-looking information. These statements relate to future events or future performance. The use of any of the words "could", "intend", "expect", "believe", "will", "projected", "estimated" and similar expressions and statements relating to matters that are not historical facts are intended to identify forward-looking information and are based on the Company's current belief or assumptions as to the outcome and timing of such future events. Actual future results may differ materially.

Additional information related to the Company is available for view on SEDAR+ at www.sedarplus.ca.

## **Description of Business**

The Company is an exploration company engaged in the acquisition and exploration of resource properties. The Company is a reporting issuer in British Columbia, Alberta and Ontario. The Company trades on the TSX Venture Exchange under the symbol "PWM".

## **Risks and Uncertainties**

The Company's principal activity is resource exploration and development. Companies in this industry are subject to many and varied kinds of risks, including but not limited to, environmental, fluctuating resource price, social, political, financial and economical. Additionally, few exploration projects successfully achieve development due to factors that cannot be predicted or foreseen. While risk management cannot eliminate the impact of all potential risks, the Company strives to manage such risks to the extent possible and practicable.

The risks and uncertainties described in this section are considered by management to be the most important in the context of the Company's business. The risks and uncertainties below are not listed in order of importance nor are they inclusive of all the risks and uncertainties the Company may be subject to as other risks may apply.

- Any resource property interests of the Company are or will be, in the near term, in the exploration stage only and consequently, exploration of the Company's resource property interests may not result in any discoveries of commercial levels of resources. If the Company's efforts do not result in any discovery of commercial resource level, the Company will be forced to look for other exploration projects or cease operations.
- The Company's current assets and activities are subject to extensive Canadian federal, provincial, territorial and local laws and regulations. The costs associated with compliance with these laws and regulations are substantial and possible future laws and regulations, changes to existing laws and regulations or more stringent enforcement of current laws and regulations by governmental authorities, could cause additional expenses, capital expenditures, restrictions on or suspensions of the Company's operations and delays in the development of its properties.

- In the ordinary course of business, the Company is required to obtain and renew governmental permits for existing operations and any ultimate development, construction and commencement of new resource or mining operations. The Company may not be able to obtain or renew permits that are necessary to its operations, or the cost to obtain or renew permits may exceed what the Company believes it can recover from a given resource property once in production. Any unexpected delays or costs associated with the permitting process could delay the development or impede the operation of a resource or mine, which could adversely impact the Company's operations and profitability.
- The Company competes with many companies possessing greater financial resources and technical abilities than itself for the acquisition of resource properties including mineral concessions, claims, leases, other mineral interests, and equipment required to conduct its activities as well as for the recruitment and retention of qualified employees.
- Substantial expenditures are required to be made by the Company to establish mineral reserves and the Company may not either discover minerals in sufficient quantities or grade to be economically feasible, or may not have the necessary required funds. Estimates of mineral reserves and mineral resources can also be affected by environmental factors, unforeseen technical difficulties and unusual or unexpected geological formations. Material changes in mineral reserve or mineral resource estimates, grades, stripping ratio or recovery rates may affect the economic viability of any project.
- The lack of available infrastructure may adversely affect the Company's operations and profitability. If adequate infrastructure is not available in a timely manner, there can be no assurance that the development of the Company's projects will be commenced or completed on a timely basis, if at all; the Company's operations will achieve anticipated results; or the construction costs and ongoing operating costs associated with the development of the Company's advanced stage exploration projects will not be higher than anticipated. In addition, unusual or infrequent weather phenomena, sabotage, government or other interference in the maintenance or provision of such infrastructure could adversely affect the Company's operations and profitability.
- The Company currently has limited insurance covering its assets or operations and as a consequence, could incur considerable costs. As a result of having limited insurance, the Company could incur significant costs that could have a materially adverse effect upon its financial condition and even cause the Company to cease operations. To date, the Company has not experienced any material losses due to hazards arising from its operations.
- Although the Company has sought and received such representations as it has been able to achieve from vendors in connection with the acquisition of or options to acquire an interest in its mining or resource properties and has conducted limited investigations of legal title to each such property, the resource and /or mining properties in which the Company has an interest may be subject to prior unregistered agreements or transfers or native land claims and title may be affected by undetected defects.
- The price of cesium, lithium, tantalum or other metals may adversely affect the economic viability of any of the Company's resource and/or mineral properties. The price of cesium, lithium and tantalum is affected by numerous factors beyond the control of the Company including producer hedging activities, the relative exchange rate of the U.S. dollar with other major currencies, demand, political and economic conditions and production levels. In addition, the price of cesium, lithium and tantalum have been volatile over short periods of time due to speculative activities. The price of other metals and mineral products that the Company may explore for have the same or similar price risk factors.

- The Company is authorized to issue an unlimited number of common shares without par value. It is the Company's intention to issue more common shares. Sales of substantial amounts of common shares (including shares issuable upon the exercise of stock options and the exercise of warrants), or the perception that such sales could occur, could materially adversely affect prevailing market prices for the common shares and the ability of the Company to raise equity capital in the future.
- The Company's future performance on the development of any mineral properties is dependent on key personnel. The loss of the services of any of the Company's executives or directors could have a material adverse effect on the Company's business.
- The Company does not generate sufficient cash flow from operations to adequately fund its future exploration activities and has relied principally upon issuance of securities and loans from related parties to fund its exploration and administrative expenditures. The Company may also seek to option out its properties in order to generate cash flows. These conditions raise substantial doubt regarding the Company's ability to continue as a going concern.
- The Company's business may be affected by changes in political and market conditions, such as interest rates, availability of credit, inflation rates, changes in laws, and national and international circumstances. Recent geopolitical events and potential economic global challenges such as the risk of higher inflation and energy crises, may create further uncertainty and risk with respect to the prospects of the Company's business.

## **Exploration Projects**

## Case Lake

Case Lake Property is located in Steele and Case townships, 80 km east of Cochrane, NE Ontario close to the Ontario-Quebec border. The Case Lake pegmatite swarm consists of six spodumene dykes: North, Main, South, East and Northeast Dykes on the Henry Dome and the West Joe Dyke on a new tonalite dome. Case Lake has the advantage of year-round road access. The Case Lake Property is 10 km x 9.5 km in size and consists of 475 cell claims which are 100% owned by Power Metals. In June 2019, Power Metals completed its option agreement requirements with a third party and the cell claims ownership was 100% transferred to Power Metals on Ontario government's Mining Lands Administration System (MLAS).

The Case Lake pegmatite swarm occurs along a subprovincial boundary between the metasedimentary Opatica Subprovince to the north and greenstone Abitibi Subprovince to the south. The Opatica Subprovince consists of the granitic Case Batholith, and the Abitibi Subprovince consists of the Scapa metasedimentary rocks (metagraywacke and garnet schist) and the Steele volcanic rocks (amphibolite) in the Case Lake area. The Case Batholith is an extensive 50 by 85 km ovoid granitic complex.

The lithium mineralization is hosted by spodumene in pegmatite dykes. The pegmatite dykes consist of muscovitealbite-K-feldspar-quartz-spodumene pegmatite zones with aplite border zone. The North, Main, South and West Joe Dykes are hosted by biotite tonalite laccolith offshoots from the Case Batholith. The East and Northeast Dykes are hosted by fine-grained biotite-garnet metasedimentary rocks.

Power Metals has conducted three exploration programs on the Case Lake Property:

- 2017 summer drill program
- 2018 winter drill program
- 2018 summer drill and mapping program
- ٠

### 2017 summer drill program

The 2017 summer drill program consisted of 5405.08 m and 50 drill holes. The drill holes intersected the North, Main, South and new Dykes. The drill holes had 30 m spacing along section and 30 m between sections. The hole length ranged from 60-150 m, azimuth of 150°C and dip 45°C. The assay highlights on Main Dyke include:

- PWM-17-08: 1.94 % Li<sub>2</sub>O, 323.75 ppm Ta over 26.0 m
- PWM-17-09: 1.23 % Li<sub>2</sub>O,148.0 ppm Ta over 16.0 m
- PWM-17-10: 1.74 % Li<sub>2</sub>O, 245.96 ppm Ta over 15.06 m
- up to 3.29 % Li<sub>2</sub>O over 1.0 m in PWM-17-08
- PWM-17-40: 2.07 % Li<sub>2</sub>O, 213.96 ppm Ta over 18.0 m
- PWM-17-40: 2.81 % Li<sub>2</sub>O, 143.33 ppm Ta over 7.0 m
- PWM-17-50: 1.31 % Li<sub>2</sub>O, 106.62 ppm Ta over 6.0 m
- PWM-17-50: 1.48 % Li<sub>2</sub>O, 179.35 ppm Ta over 11.0 m

The 2017 drill program extended the Main Dyke spodumene pegmatite zone 250 m to the west of the historic drill holes. Drilling has also shown the Main Dyke Zone is typically 32-35 m wide close to surface and consists of multiple spodumene pegmatite dykes at depth.

Drilling also discovered two new spodumene pegmatite dykes located between the Main Dyke and the South Dyke. The dykes have similar mineralogy to the Main Dyke with aplite border zone, spodumene granite and quartz + spodumene core zone. The first new dyke was intersected in holes PWM-17-42 and PWM-17-43 and then targeted to intersect it again in holes PWM-17-44 and PWM-17-49. This new dyke is located 20-40 m down hole from the Main Dyke and 35-40 m vertical depth from the surface. The second new spodumene pegmatite dyke was intersected in holes PWM-17-42 and PWM-17-49. It is located 50 m down hole from the Main Dyke and 50-80 m vertical depth from surface.

Assay highlights for the first new dyke include:

- PWM-17-49: 1.61 % Li2O and 143.8 ppm Ta over 3.0 m
- PWM-17-49: 2.13 % Li2O and 265.0 ppm Ta over 1.0 m

As a result of drilling on the Main Dyke, Power Metals identified that the Main, North, South, East, and Northeast pegmatite Dykes are not hosted by the Case Batholith as previously thought, but by a single laccolith (i.e., dome). The Case Batholith is a 50 x 85 km ovoid granitic complex characterized by a gravity low. Power Metals has identified that the Batholith has multiple laccolith domes along its margins. The domes are visible in Google Earth images as white outcrops and are topographic highs. A total of nine domes have been identified on the Case Lake Property and are exploration targets for additional pegmatites dykes.

Prospecting discovered high-grade very coarse grained spodumene mineralization at the surface at the Northeast Dyke and spodumene mineralization on the East Dyke. The mineralogy of the newly discovered spodumene mineralization on the Northeast Dyke is similar to that in the Main Dyke with spodumene chip assay results ranging from 6.04% to 7.14% Li2O. The East Dyke, which was previously thought to be barren, was discovered to contain a mineralized zone containing up to 10% fine to coarse grained spodumene ranging in size from 0.5-6cm and grading up to 2.56 % Li2O.

### 2018 winter drill program

The Northeast Dyke is located 900 m northeast of the Main Dyke, along the same strike as North and Main Dykes and within the same tonalite dome as North and Main Dykes. The Northeast Dyke has a pair of parallel pegmatite dykes (i.e., north and south outcrops) similar to North and Main Dykes. The Northeast Dyke is likely emplaced along the same deep-seated structure as North and Main Dykes.

Megacrysts of spodumene were discovered on the Northeast Dyke in the fall of 2017 and this discovery was followed up with a drill program in January 2018. The 2018 winter drill program consisted of 3020.0 m and 33 drill holes. The drill holes ranged in length from 44-209 m.

Assay highlights include:

- 1.09 % Li<sub>2</sub>O and 118 ppm Ta over 6.0 m, from 25.0 to 31.0 m, PWM-18-71
- Including 1.51 % Li<sub>2</sub>O, 140 ppm Ta and 2.52 % Cs<sub>2</sub>O over 1.0 m, from 25.0 to 26.0 m, PWM-18-71

### 2018 summer drill and mapping program

The 2018 summer drill program consisted of 4571 m and 44 drill holes. The drill holes range in length from 20 to 303 m. The drilling targets included: infill drilling on the Main Dyke, follow up drilling on the new dykes between Main and South Dykes found at the end of the 2017 drill program, East Dyke extension and discovery of West Joe Dyke.

Drill hole PWM-18-84 was a longitudinal hole designed to test the continuity of the Main Dyke along strike and down dip. The two high grade intervals for PWM-18-84 listed below are separated by a quartz core.

Assay highlights include:

- 1.42 % Li<sub>2</sub>O, 158 ppm Ta over 19.17 m, from 2.00 to 21.17 m, PWM-18-84, Main Dyke
- 1.17 % Li<sub>2</sub>O, 193 ppm Ta over 27.16 m, from 54.84 to 82.00 m, PWM-18-84, Main Dyke

Four separate spodumene pegmatite dykes were intersected in drill holes PWM-18-85, 86 and 87 in close proximity to the Main Dyke. Thus, they will add to a future resource on the Main Dyke.

Assay highlights on the new dykes include:

- 1.92 % Li<sub>2</sub>O over 1.05 m, from 68.62 to 69.67 m, PWM-18-85
- 1.58 % Li<sub>2</sub>O over 0.67 m, 63.63 to 64.30 m, PWM-18-86
- 1.83 % Li<sub>2</sub>O over 0.97 m, 30.43 to 31.40 m, PWM-18-87

The new dykes between the Main and South Dykes are open along strike.

In July/August 2018, Power Metals completed 10 drill holes, 987.63 m (PWM-18-100 to 109) to extend the East Dyke by 320 m westward from known outcrop. The East Dyke now has a total strike length of 1.1 km. This was the first drill hole on the East Dyke, as it was not drilled historically.

### West Joe Dyke

In August 2018, Power Metals geologist discovered West Joe spodumene pegmatite, 790 m west of Little Joe Lake, 1.6 km southwest of the western edge of the Main Dyke and 3.0 km southwest of the Northeast Dyke. Two days after the discovery, spodumene was intersected in drill hole PWM-18-111 at West Joe. Power Metals drilled 18 holes, 1195.73 m (PWM-18-111 to 127) on West Joe Dyke.

Drilling on the West Joe Dyke intersected exceptionally high-grade lithium intervals:

- 3.88 % Li<sub>2</sub>O, 925 ppm Ta over 1.0 m, from 11.0 to 12.0 m, PWM-18-111
- 3.43 % Li<sub>2</sub>O, 264 ppm Ta over 1.05 m, from 7.63 to 8.07 m, PWM-18-111B
- 3.07 % Li<sub>2</sub>O, 611 ppm Ta, 2.31 % Cs<sub>2</sub>O over 1.0 m, from 46.68 to 47.68 m, PWM-18-116
- 3.88 % Li<sub>2</sub>O, 232.0 ppm Ta over 0.82 m, from 42.18 to 43.00 m, PWM-18-124
- 3.20 % Li<sub>2</sub>O, 468.93 ppm Ta over 2.10 m, from 26.60 to 28.70 m, PWM-18-123
- 2.85 % Li<sub>2</sub>O, 207.0 ppm Ta over 0.30 m, from 20.20 to 20.50 m, PWM-18-123

Longitudinal drill hole PWM-18-123 intersected high-grade Lithium (Li) and Tantalum (Ta) mineralization:

- 0.72 % Li<sub>2</sub>O and 126.43 ppm Ta over 20.43 m, from 0.07 to 20.50 m
- 1.75 % Li<sub>2</sub>O and 385.38 ppm Ta over 10.91 m, from 23.42 to 34.33 m

These two high grade intervals were separated by 2.92 m of tonalite. This is a total of 31.34 m of high-grade Li and Ta mineralization in longitudinal drill hole PWM-18-123.

Drill hole PWM-18-124 had similar excellent results:

- 1.45 % Li<sub>2</sub>O and 481.38 ppm Ta over 17.00 m, 1.00 to 18.00 m
- 1.87 % Li<sub>2</sub>O and 518.19 ppm Ta over 14.30 m, 37.50 to 51.80 m

Also, for a total of 31.30 of high-grade Li and Ta mineralization in this longitudinal hole.

Power Metals drilled holes PWM-18-123 and 124 parallel to the West Joe Dyke to confirm the down dip continuity.

In addition to Lithium and Tantalum mineralization, West Joe Dyke also contains Cesium (Cs) mineralization as shown by the presence of pollucite in drill core and exceptionally high-grade Cs intervals:

- 14.70 % Cs<sub>2</sub>O over 1.0 m, 13.0 to 14.0 m, PWM-18-126
- 12.40 % Cs<sub>2</sub>O over 1.0 m, 10.0 to 11.0 m, PWM-18-112
- 6.74 % Cs<sub>2</sub>O over 5.0 m, 11.0 to 16.0 m, PWM-18-126

Pollucite is rare in pegmatites in Ontario, as it has only been identified in five pegmatite localities in the province: Power Metals owned Case Lake, Tot Lake and Marko's pegmatites and two other localities. The presence of pollucite in drill core is spatially associated with high-grade Lithium and Tantalum mineralization and should indicate very low iron contents in the spodumene.

Elevated Cs assays and pollucite has been previously identified in drill hole PWM-18-49 in the first new dyke below Main Dyke:

• 2.00 % Cs<sub>2</sub>O over 2.0 m interval, from 32.45 to 34.45 m

Elevated Cs assays has also been identified in drill hole PWM-18-71 in the Northeast Dyke:

• 2.52 % Cs<sub>2</sub>O over 1.0 m interval, from 25.0 to 26.0 m

The presence of Cesium mineralization in West Joe, Main and Northeast Dykes along the same strike suggests a common origin for these dykes and the possibility of more Li-Cs-Ta mineralization to be found.

### Mapping

From May to September 2018, Power Metals also completed a mapping program on 8 of the 9 tonalite domes in search of spodumene pegmatites similar to the Main Dyke on the Henry Dome. Exploration mapping highlights include:

- Identified spodumene in pegmatite on Dome 9.
- Discovery of West Joe Dyke on a new dome, not previously identified.
- Completed DGPS survey to  $\pm$  20 cm accuracy of all 127 Power Metals drill holes on the Property.
- Three new spodumene occurrences were identified along the South Dyke. This is the first time that spodumene has been found on the 320 m long South Dyke.

Dome 9 occurs 2.7 km northeast of the Main Dyke and 1.6 km northeast of the Northwest Dyke. A beryl pegmatite 3 m wide with pale green beryl crystals 7 x 11 cm long was found in the central part of the dome. A 10 m wide pegmatite dyke with lepidolite, blocky K-feldspar and yellow muscovite was discovered near the beryl dyke. Seven other pegmatite dykes were also found on Dome 9. All of the pegmatite dykes found to date on Dome 9 have a strike similar to that of the Main Dyke in the Henry Dome.

### Case Lake exploration targets

West Joe, North, Main and Northeast Dykes occur along a SW-NE trend and have the same spodumene mineralization (Figure 1). Dome 9 is on the same strike as the spodumene pegmatites (Figure 2). This entire 5.0 km long corridor is an exploration target for addition spodumene pegmatites.

Proposed drilling along this corridor would target: West Joe Dyke, between West Joe and Main Dykes, between Main and Northeast Dykes, Dome 9 and East Dyke. West Joe Dyke is a three-commodity pegmatite: Li-Cs-Ta. North, Main and Northeast Dykes are two commodity pegmatites: Li-Ta, although Main and Northeast Dykes have trace Cs mineralization which should be further explored. Once access to Dome 9 is improved with a trail, Dome 9 should be stripped to look for spodumene pegmatites.

### Cesium at Case Lake

In January of 2020, Power Metals Corp. formed a Strategic Review Committee responsible for reviewing several options regarding the Company's Case Lake Property. These options include the continuation of further drilling and development at Case Lake, a potential joint-venture with a strategic partner or the potential sale of the property. This decision came at a time when the Company began to see a lot of interest around the Cesium discovery at the West Joe Dyke.

The Company conducted stripping and channel sampling programs at the property this Spring/Summer with the purpose of exposing, sampling and assaying Cesium mineralization on surface outcrops at West Joe Dyke and to find more Cs-bearing pegmatite dykes nearby.

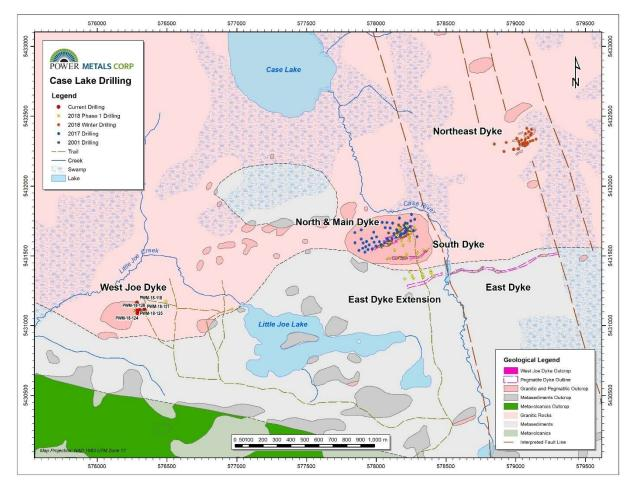


Figure 1 Case Lake Property showing the location of West Joe Dyke, Main Dyke, East and Northeast Dyke drilling.

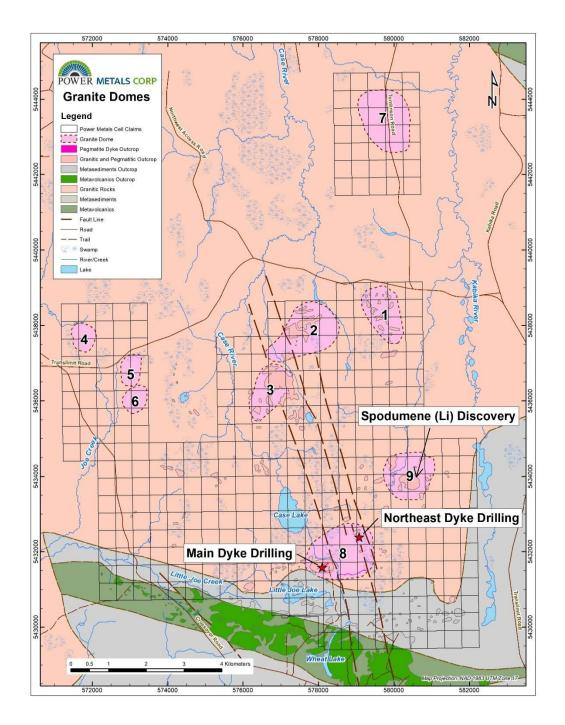


Figure 2 Case Lake geology map showing the location of 9 domes and spodumene discovery on Dome 9.

### **Case Lake Expansion**

During the year ended November 30, 2020, the company staked an additional 107 cell claims to expand Case Lake Property, Cochrane, northeastern Ontario. The staking added 4 additional granitic domes to the Case Lake Property bringing the total to 14 domes. Each dome has the potential to host Li-Cs-Ta pegmatite dykes close to surface. The new domes are Abbotsford, Joe Creek, Kenning Lake and Circle Lake.

The highlight of the staking is the acquisition of the Abbotsford dome in Abbotsford township. The Abbotsford dome is located on the east end of the 12 km long mineralization trend from West Joe Dyke to Main Dyke to Northeast Dyke to Dome 9. The Abbotsford dome has excellent access with the Trans limit Road next to it as well as several logging trails within in it. The dome also has abundant outcrop.

The Joe Creek dome is located west of the Case Lake Property, and Kenning Lake and Circle Lake domes are located northwest of the Case Lake Property. The staking of these three domes is part of Power Metals regional exploration plan. All three domes have excellent road access which include logging trails. All three domes have abundant outcrop and are topographic highs.

The claims were staked following our exploration model first described in Power Metals press release dated Nov. 6, 2017. The Li-Cs-Ta pegmatites at Case Lake are hosted by biotite tonalite domes (laccoliths) within the Case Lake Batholith. The dome shape was confirmed by the 2017 drill program. Main, North, East, South and Northeast spodumene pegmatite dykes are exposed on surface and are hosted by the Henry Dome (also known as Dome 8). The West Joe Li-Cs-Ta pegmatite dyke is exposed on surface and is hosted by a new dome (Dome 10). Case Lake Property had 9 identified domes plus the new dome for West Joe. The new staking adds 4 more granitic domes to the Case Lake Property. Each of the newly staked domes have the potential to host Li-Cs-Ta pegmatites.

Power Metals discovered West Joe spodumene pegmatite dyke at the end of the 2018 drill program. Power Metals built a drill trail to access claims on the west side of Little Joe Lake which lead to the discovery. There has been no historic exploration around West Joe Dyke. Power Metals drilled 18 drill holes for a total of 1195.7 m on West Joe Dyke. Cesium ore mineral, pollucite, was intersected in six drill holes at a vertical depth of 5 to 40 m. While the high-grade Lithium and Tantalum (Li and Ta) mineralization at West Joe were obvious to the geologists in the field, the grade of the Cs mineralization was not realized until assays were received after the drill program was completed. Power Metals were drilling West Joe to target Li mineralization and now want to change the focus to the Cs mineralization. Power Metals is fortunate that all three commodities (LiCs-Ta) occur in the same pegmatite dyke.

An additional 8 cell claims were staked to connect the Crossover Road to West Joe Dyke. These claims will give Power Metals the ability to build a shorter access trail about 1.8 km long to West Joe Dyke as opposed to the current 4.5 km long access trail from the Crossover Road. An additional 13 claims were staked to connect the Case Lake Property to Dome 7 on Tomlinson Road for land management.

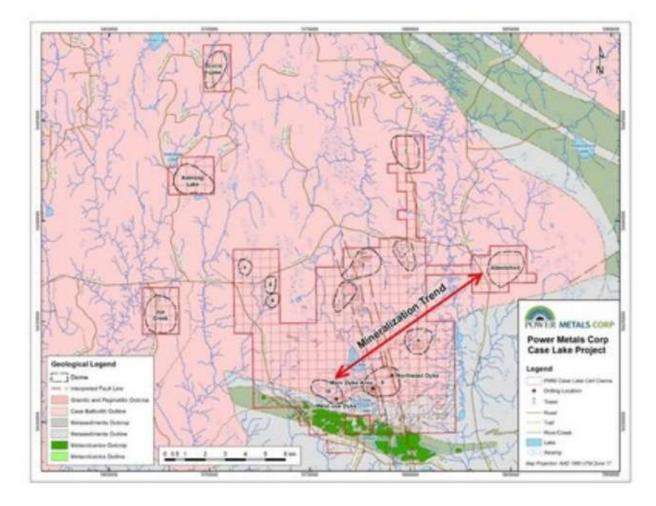


Figure 3 Geology map of Case Lake showing the location of granitic domes.

West Joe Dyke contains Cesium (Cs) mineralization as shown by the presence of pollucite in drill core and exceptionally high-grade Cs intervals:

- 14.70 % Cs2O over 1.0 m, 13.0 to 14.0 m, PWM-18-126
- 12.40 % Cs2O over 1.0 m, 10.0 to 11.0 m, PWM-18-112
- 6.74 % Cs2O over 5.0 m, 11.0 to 16.0 m, PWM-18-126

Elevated Cs assays and pollucite has been previously identified in drill hole PWM-18-49 in the first new dyke below Main Dyke:

• 2.00 % Cs2O over 2.0 m interval, from 32.45 to 34.45 m

Elevated Cs assays has also been identified in drill hole PWM-18-71 in the Northeast Dyke:

• 2.52 % Cs2O over 1.0 m interval, from 25.0 to 26.0 m

### 2022 Drill Program

On April 13, 2022, Power Metals announced that it had received an exploration permit for drilling on its 100% owned Case Lake property. The exploration permit is valid for three years and Power Metals has begun planning a first phase of a 5,000-meter drill program and geological mapping program to commence in late spring 2022. The program will consist of approximately 50 shallow drill holes at Case Lake focusing on the Company's Li-Cs-Ta West Joe Dyke. The objective of this program is to expand the lithium-cesium-tantalum mineralization previously discovered at West Joe during the Company's 2018 drill program.

Concurrently to planning and commencing the 2022 drill program, Power Metals also announced as of April 27, 2022 that the Company will begin the process to acquire an Advanced Exploration Permit on its 100% owned Case Lake property from Ontario's Ministry of Northern Development, Mines, Natural Resources and Forestry. The Advanced Exploration requirements will be completed concurrently with the 5,000-meter upcoming drill program. The permit will allow for excavation of surface material up to 10,000 tonnes to be used for as a bulk sample for metallurgical testing by Sinomine.

On July 12, 2022, Power Metals provided an update on drill program at the Company's 100% owned Case Lake Property. The Company completed an initial 8 drill holes on the Case Lake lithium property and has intersected substantial spodumene (lithium ore mineral) mineralization in every hole. A total of 4 drill holes (PWM-22-128 to 131) were completed for a total of 256 m on the West Joe Dyke. A total of 4 drill holes (PWM-22-132 to 135) were completed for a total of 435 m on the Main Dyke. The purpose of each drill hole was to infill on known mineralization to aid in a future resource estimate. These holes are part of Power Metals' fully-funded 5,000 meter 2022 summer drill program at Case Lake.

West Joe Dyke drill holes PWM-22-128 to 131 are along section following the West Joe Dyke down dip. These holes intersected spodumene (Li) and lepidolite (Li):

- 17.56-24.40 m, interval 6.84 m, spodumene and lepidolite, PWM-22-128, spodumene is up to 9 x 3 cm in size (Figure 1)
- 23.88-25.84 m, interval 1.96 m, spodumene, PWM-22-129, spodumene is up to 5 x 2 cm in size
- 36.51-43.02 m, interval 6.51m, spodumene, PWM-22-129, including 0.7 m with about 20 volume % spodumene
- 54.21-57.18 m, interval 2.97 m, spodumene, PWM-22-130, including 0.29 m with about 25 volume % spodumene (Figure 2)
- 61.83-64.09 m, interval 2.26 m, spodumene, PWM-22-131, including 1.3 m with about 10-15 volume% spodumene



Purple lepidolite (Li) vein at 19.9 m, PWM-22-128, West Joe Dyke (CNW Group/POWER METALS CORP)

Figure 1 Purple lepidolite (Li) vein at 19.9 m, PWM-22-128, West Joe Dyke



White spodumene at 55 m in the top row and white coarse-grained cleavelandite in the second row, PWM-22-130, West Joe Dyke (CNW Group/POWER METALS CORP)

Figure 2 White spodumene at 55 m in the top row and white coarse-grained cleavelandite in the second row, PWM-22-130, West Joe Dyke

Main Dyke drill holes PWM-22-132 to135 intersected wide zones of spodumene pegmatite on the Main Dyke:

- 2.05-27.64 m, interval 25.59 m, PWM-22-132, including 9.5 m of 10 volume % spodumene
- 37.42-65.41 m, interval 27.99 m, PWM-22-133, including 6.6 m of 15 volume % spodumene
- 19.65-25.5 m, interval 5.85 m, PWM-22-134 with 15 volume % spodumene (Figure 3)
- 25.5-28.1 m, interval 2.6 m, PWM-22-134, quartz core with coarse-grained white spodumene (Figure 3)
- 28.1-36.2 m, interval 8.1 m, PWM-22-134, including 5.75 m of 25 volume % spodumene
- 40.76-48.37 m, interval 7.61 m, PWM-22-134, including 2.74 m of 25 volume % spodumene
- 6.33-32.53 m, interval 26.2 m, PWM-22-135, including 13.45 m of < 15 volume % spodumene

Visual mineral estimates of spodumene content does not necessarily indicate Li2O % grade in assays. Drill core samples from PWM-22-132 have been cut and submitted to SGS Cochrane lab for preparation and assay. Assays are pending and will be disclosed once received.



Abundant green spodumene in top core box and white and green spodumene in bottom box, last row is quartz core with coarse-grained spodumene, boxes 5 and 6, 20-29 m, PWM-22-134, Main Dyke. (CNW Group/POWER METALS CORP)

Figure 3 Abundant green spodumene in top core box and white and green spodumene in bottom box, last row is quartz core with coarse-grained spodumene, boxes 5 and 6, 20-29 m, PWM-22-134, Main Dyke.

Drill holes PWM-22-132 to 135 also intersected the new spodumene dyke below the Main Dyke:

- 56.02-57.95 m, interval 1.93 m, PWM-22-132
- 85.07-85.8 m, interval 0.73 m, PWM-22-133
- 47.14-47.81 m, interval 0.67 m, PWM-22-135

### **Quality Control**

The drill core was sampled so that 1 m of the Case Batholith tonalite host rock was sampled followed by 1 m long samples of the pegmatite dyke and 1 m of the Case Batholith. The sampling followed lithology boundaries so that only one lithology unit is within a sample, except for the < 20 cm pegmatite veins in tonalite which were merged into one sample. The drill core samples were delivered to SGS preparation lab in Cochrane by Power Metals' geologists. The core will be prepared at SGS Garson and analyzed at SGS Burnaby, British Columbia which has ISO 17025 certification. Every 20 samples included one external quartz blank, one external lithium standard and one core duplicate. The ore grade Li2O% was prepared by sodium peroxide fusion with analysis by ICP-OES with a detection limit of 0.002 % Li2O.

On August 19, 2022, Power Metals provided an update on drill program at the Company's 100% owned Case Lake Property. The drill holes intersected high-grade Li, Cs and Ta (Lithium, Cesium and Tantalum) mineralization on the West Joe Dyke and Li and Ta mineralization on the Main Dyke.

The lithium mineralization is mainly spodumene, but also lepidolite at West Joe and is spodumene on the Main Dyke. Cesium mineralization is pollucite at West Joe and Ta mineralization is Ta-oxides at West Joe and Main Dykes.

Assay highlights on West Joe Dyke include (Table below):

- 1.11 % Li2O (lithium), 2.15 % Cs2O (cesium) and 365.46 ppm Ta (tantalum) over 6.84 m, PWM-22-128 (Figure 1)
- 1.28 % Li2O, 6.53 % Cs2O and 324.0 ppm Ta over 1.0 m, PWM-22-128
- 1.75 % Li2O, 0.06 % Cs2O and 221.0 ppm Ta over 1.0 m, PWM-22-129
- 1.74 % Li2O, 0.01 % Cs2O, 197.0 ppm Ta over 0.79 m, PWM-22-130. Table 1 Assay highlights for West Joe Dyke, drill holes PWM-22-128 to 131.

Drill Hole	Including	From (m)	To (m)	Length (m)	Li2O (%)	Cs2O (%)	Ta (ppm)
PWM-22-128		17.56	24.40	6.84	1.11	2.15	365.46
PWM-22-128	including	19.00	22.00	3.00	1.33	4.42	232.13
PWM-22-128	including	19.00	20.00	1.00	1.73	4.90	88.40
PWM-22-128	including	21.00	22.00	1.00	1.28	6.53	324.00
PWM-22-128	including	22.00	23.00	1.00	0.71	0.68	831.00
PWM-22-129		23.88	25.84	1.96	0.40	0.05	287.14
PWM-22-129		41.00	42.00	1.00	1.75	0.06	221.00
PWM-22-130		40.73	41.73	1.00	0.05	0.02	1487.00
PWM-22-130		54.21	56.00	1.79	1.36	0.03	174.09
PWM-22-130	including	54.21	55.00	0.79	1.74	0.01	197.00
PWM-22-131	-	62.60	63.63	1.03	0.77	0.03	53.10

Table 1 Assay highlights for West Joe Dyke, drill holes PWM-22-128 to 131.

Drill holes are oriented perpendicular to the strike length of the pegmatite, so mineralization is close to true width.



Figure 1 - Pollucite-spodumene-Ta-oxides West Joe Dyke pegmatite, Case Lake

Drill hole PWM-22-131 intersected biotite-rich metasedimentary host rock with elevated Li, Rb and Cs contents from 45.89-47.30 m, 1.41m interval with 0.49 % Li2O, 3094 ppm Rb and 0.47 % Cs2O. This metasomatized host rock can be used as a pathfinder to locate blind pegmatites on the property.

Assay highlights on Main Dyke include (Table 2):

- 1.71 % Li2O and 240.77 ppm Ta over 12.0 m, PWM-22-132 (Figure 2)
- 1.20 % Li2O and 218.68 ppm Ta over 19.0 m, PWM-22-133.

Table 2 Assay highlights for Main Dyke, drill holes PWM-22-132 and 133.

				Length	Li2O	Та
Drill Hole	Including	From (m)	To (m)	(m)	(%)	(ppm)
PWM-22-132		11.00	25.00	12.00	1.71	240.77
PWM-22-132	including	15.00	24.00	9.00	1.99	273.36
PWM-22-133	-	39.00	59.00	19.00	1.20	218.68
PWM-22-133	including	40.00	41.00	1.00	2.81	74.30
PWM-22-133	including	56.00	58.00	2.00	2.49	146.50

Drill holes are oriented perpendicular to the strike length of the pegmatite, so mineralization is close to true width.



Figure 2 - Spodumene pegmatite, Main Dyke, drill hole PWM-22-132.

Power Metals' 2022 summer drill program is for 5,000 m and over 2,000 m has been completed to date. This press release reports assays received to date from drill hole PWM-22-128 to 131 on the West Joe Dyke and drill holes PWM-22-132 and 133 on the Main Dyke. The purpose of each drill hole was to infill on known mineralization to aid in a future resource estimate.

Drill hole collar coordinates are given in Table 3.

Table 3 West Joe and Main Dyke, Case Lake drill hole collar coordinates. NAD 83, Zone 17. Trimble DGPS survey with 2 cm accuracy in the horizontal.

			<b>Bevation</b>	Azimuth	Dip	Length
Drill Hole	Easting (m)	Northing (m)	(m)	(°)	(°)	(m)
PWM-22-128	576303.19	5431120.71	344.48	170	-45	42
PWM-22-129	576301.01	5431131.20	343.99	170	-45	52
PWM-22-130	576296.52	5431156.87	341.39	170	-45	75
PWM-22-131	576295.62	5431166.32	339.45	170	-45	87
PWM-22-132	578235.18	5431690.26	347.46	150	-45	111
PWM-22-133	578184.92	5431705.06	344.34	150	-45	177

## **Quality Control**

The drill core was sampled so that 1 m of the Case Batholith tonalite host rock was sampled followed by 1 m long samples of the pegmatite dyke and 1 m of the Case Batholith. The sampling followed lithology boundaries so that only one lithology unit is within a sample, except for the < 20 cm pegmatite veins in tonalite which were merged into one sample. The drill core samples were delivered to SGS preparation lab in Cochrane by Power Metals' geologists. The core was prepared at SGS Garson and analyzed at SGS Burnaby, British Columbia which has ISO 17025 certification. Every 20 samples included one external quartz blank, one external lithium standard and one core duplicate. The ore grade Li2O% was prepared by sodium peroxide fusion with analysis by ICP-OES with a detection limit of 0.002 % Li2O. The ore grade Cs2O% was prepared by acid digestion with analysis by AAS with a detection limit of 0.01 % Cs. A QA/QC review of the standards and blanks for this drill program indicate that they passed and the drill core assays are accurate and not contaminated.

On September 8, 2022, Power Metals provided an update on drill program at the Company's 100% owned Case Lake Property. Two drill holes have intersected high-grade Li and Ta (Lithium and Tantalum) mineralization on the Main Dyke.

The lithium mineralization is spodumene on the Main Dyke. Coarse-grained green spodumene and fine-grained white spodumene occur in the inner intermediate zone of the Main Dyke with quartz and feldspars.

Assay highlights on Main Dyke include (Table 1):

- 1.58 % Li2O and 143.1 ppm Ta over 15.0 m, PWM-22-134 (Figure 1)
- 3.08 % Li2O and 74.4 ppm Ta over 1.0 m, PWM-22-134
- 1.86 % Li2O and 130.7 ppm Ta over 19.0 m, PWM-22-135 (Figure 2)
- 3.68 % Li2O and 84.0 ppm Ta over 1.0 m, PWM-22-135
- 3.01 % Li2O and 546.5 ppm Ta over 2.0 m, PWM-22-135.

22-134 and	22-134 and 135 and exploration hole PWM-22-136.							
Drill hole	including	From (m)	To (m)	Length (m)	Li <sub>2</sub> O(%)	Ta (ppm)		
PWM-22-134		19.00	34.00	15.00	1.58	143.1		
PMM-22-134	including	20.00	21.00	1.00	3.08	74.4		
PMM-22-134	including	22.00	23.00	1.00	2.19	356.0		
PMM-22-134	including	30.00	34.00	4.00	2.16	180.3		
PMM-22-134		38.62	39.78	1.16	0.49	74.0		
PMM-22-134		40.76	44.00	3.24	2.06	60.6		
PMM-22-135	including	42.00	43.00	1.00	3.68	84.0		
PWM-22-135	-	7.00	31.00	19.00	1.86	130.7		
PMM-22-135	including	8.00	17.00	9.00	2.35	240.2		
PWM-22-135	including	13.00	15.00	2.00	3.01	546.5		
PMM-22-135	including	20.00	21.00	1.00	2.24	19.7		
PMM-22-135	including	29.00	31.00	2.00	2.39	49.9		
PWM-22-135		47.14	47.81	0.67	0.76	92.1		
PWM-22-136		83.54	83.71	0.17	0.005	215.0		
PWM-22-136		115.70	115.93	0.23	0.011	193.0		

# Table 1 Assay highlights for Main Dyke, drill holes PWM-22-134 and 135 and exploration hole PWM-22-136.

Drill holes are oriented perpendicular to the strike length of the pegmatite, so mineralization is close to true width.



Figure 1 Spodumene pegmatite, 26.9-53.0 m, drill hole PWM-22-134, Main Dyke, Case Lake Property.



Figure 2 Spodumene pegmatite, 1.31 – 23.18 m, drill hole PWM-22-135, Main Dyke, Case Lake Property.

Exploration drill hole PWM-22-136 is located 514 m east of the Li-Cs-Ta West Joe Dyke along strike. This exploration hole intersected the outermost pegmatite zones with high grade Ta mineralization (193 and 215 ppm Ta) (Table 1). Additional drill holes will be drilled around it to try to find the lithium mineralization which should be associated with the Ta mineralization to expand the lithium mineralization at West Joe.

Power Metals 2022 summer drill program is for 5000 m and over 2700 m has been completed to date. This press release reports assays received to date from drill hole PWM-22-134 and 135 on the Main Dyke and exploration drill hole PWM-22-136 514 km east of West Joe Dyke. The purpose of each drill hole on the Main Dyke was to infill on known mineralization to aid in a future resource estimate. The purpose of the exploration hole is to expand the lithium mineralization at West Joe. Assays pending will be released once received. Drill hole collar coordinates are given in Table 2.

Table 2 Main Dyke and exploration, Case Lake drill hole collar coordinates. NAD 83, Zone 17. Trimble DGPS survey with 2 cm accuracy in the horizontal.

	Easting	Northing	Bevation	Azimuth	Dip	Length
Drill Hole	(m)	(m)	(m)	(°)	(°)	(m)
PWM-22-134	578163.63	5431658.65	348.49	150	-45	84
PWM-22-135	578170.60	5431645.06	350.02	150	-45	63
PWM-22-136	576858.74	5431143.43	341.82	180	-45	125

## **Quality Control**

The drill core was sampled so that 1 m of the Case Batholith tonalite host rock was sampled followed by 1 m long samples of the pegmatite dyke and 1 m of the Case Batholith. The sampling followed lithology boundaries so that only one lithology unit is within a sample, except for the < 20 cm pegmatite veins in tonalite which were merged into one sample. The drill core samples were delivered to SGS preparation lab in Cochrane by Power Metals' geologists. The core was prepared at SGS Garson and analyzed at SGS Burnaby, British Columbia which has ISO 17025 certification. Every 20 samples included one external quartz blank, one external lithium standard and one core duplicate. The ore grade Li2O% was prepared by sodium peroxide fusion with analysis by ICP-OES with a detection limit of 0.002 % Li2O. A QA/QC review of the standards and blanks for this drill program indicate that they passed and the drill core assays are accurate and not contaminated.

On October 13, 2022, Power Metals provided an update on drill program at the Company's 100% owned Case Lake Property.

Highlights Include (Table 1):

- 24.07 % Cs2O, 0.63 % Li2O, 34.2 ppm Ta over 1.0 m, 15.0 to 16.0 m, PWM-22-143
- 20.36 % Cs2O, 2.28 % Li2O, 15.7 ppm Ta over 1.0 m, 14.0 to 15.0 m, PWM-22-143
- 22.22 % Cs2O, 1.46 % Li2O, 25.1 ppm Ta over 2.00 m, 14.0 to 16.0 m, PWM-22-143
- 7.65 % Cs2O, 1.45 % Li2O, 247.1 ppm Ta over 7.09 m, 11.96 to 19.05 m, PWM-22-143 (Figure 1).
- 1.94 % Cs2O, 2.20 % Li2O, 466.0 ppm Ta over 8.98 m, 20.97 to 29.95 m, PWM-22-144
- 2.71 % Cs2O, 4.75 % Li2O, 396.0 ppm Ta over 2.00 m, 24.00 to 26.00 m, PWM-22-144
- 3.66 % Cs2O, 1.05 % Li2O, 1440.0 ppm Ta over 1.00 m, 48.00 to 49.00 m, PWM-22-147

Drilling on the West Joe Dyke has intersected multiple pollucite intervals with up to 24.07 % Cs2O at a shallow depth of 15.00 m in drill hole PWM-22-143. Pollucite is the only ore mineral of Cs. The West Joe pollucite zone is characterized by secondary lepidolite (Li) and muscovite along fractures in massive white pollucite. The pollucite zone is enclosed within the inner intermediate zone consisting of coarse-grained pale green spodumene (Li), coarse-grained white K-feldspar enriched in Rubidium (Rb), and Ta-oxide minerals.

SGS Burnaby, British Columbia analytical lab was so surprised by the exceptionally high cesium assays that they assayed the samples multiple times and further sent the samples to SGS Lakefield, Ontario which confirmed the numbers and signed off on the assay certificate. Dr. Julie Selway, former VP of Exploration, reassured SGS that the cesium results were to be expected because pollucite was visible in the drill core.

BHD	including	From (m)	To (m)	Length (m)	Li <sub>2</sub> O (%)	Cs <sub>2</sub> O(%)	Ta (ppm)	Rb (ppm)
PWM-22-141 PWM-22-141	including	16.90 17.96	20.78 20.00	3.88 2.04	1.95 2.65	0.078 0.099	480.5 678.1	1156 1512
PWM-22-142 PWM-22-142	including	38.00 39.00	41.39 41.00	3.39 2.00	1.08 1.59	0.092	315.2 282.5	1957 1386
PWM-22-143 PWM-22-143 PWM-22-143 PWM-22-143	including including including	11.96 14.00 14.00 15.00	19.05 16.00 15.00 16.00	<b>7.09</b> <b>2.00</b> 1.00 1.00	1.45 1.46 2.28 0.63	7.65 22.22 20.36 24.07	247.1 25.1 15.7 34.2	3043 4126 3784 4468
PVM-22-144 PVM-22-144 PVM-22-144 PVM-22-144	including including including	20.97 23.00 24.00 26.00	29.95 28.00 26.00 28.00	8.98 5.00 2.00 2.00	2.20 3.00 <b>4.75</b> 2.22	<b>1.94</b> 3.18 <b>2.71</b> 3.04	466.0 520.3 396.0 904.0	2754 3300 876 2625
PWM-22-145 PWM-22-145	including	28.82 28.82	33.00 30.00	4.18 1.18	1.08 1.73	0.08	288.0 368.0	1726 1208
PWM-22-145 PWM-22-146		43.60 32.97	44.00 34.90	0.40 1.93	1.54 1.18	1.28 0.03	234.0 454.3	2533 350
PVM-22-147 PVM-22-147 PVM-22-147	including including	46.60 47.00 48.00	52.00 48.00 49.00	5.40 1.00 1.00	2.27 3.43 1.05	0.82 0.07 <b>3.66</b>	687.9 736.0 <b>1440.0</b>	1149 1515 2126

Table 1 Assay highlights for West Joe Dyke, drill holes PWM-22-141 to 147.

Drill holes are oriented perpendicular to the strike length of the pegmatite, so mineralization is close to true width.



Figure 1 Pollucite-spodumene-Ta-oxides, PWM-22-143, West Joe Dyke pegmatite, Case Lake.

The pollucite zone at West Joe differs from the other three global cesium mines in that at West Joe spodumene is the dominant lithium mineral whereas at the other cesium mines petalite and lepidolite are the dominant lithium minerals.

The primary use of the cesium mined at Tanco, Manitoba is for cesium formate brines used for high pressure, high temperature well drilling for oil and gas. Cesium bromide is used in infrared detectors, optics, photoelectric cells,

scintillation counters and spectrometers (USGS Mineral Commodity Summaries 2022). Cesium isotopes are used in atomic resonance frequency in standard atomic clocks which play a vital role in aircraft guidance systems, global positioning satellites and internet and cellular telephone transmissions (USGS Mineral Commodity Summaries 2022).

West Joe Dyke was discovered for its spodumene (Li) mineralization in August 2018. Drilling on the Dyke lead to the discovery of cesium mineralization in the fall of 2018 with six drill holes intersecting pollucite in drill core (i.e., PWM-18-111, 112, 116, 123, 124 and 126). The best assay was 6.74 % Cs2O over 5.00 m, 11.00 to 16.00 m interval including 14.70 % Cs2O over 1.00 m, 13.00 to 14.00 m interval from drill hole PWM-18-126 (PWM press release dated Nov. 13, 2018). Summer 2022 drilling has intersected pollucite in five drill holes (i.e., PWM-22-128, 143, 144, 145 and 147). Cesium assays of 6.53 % Cs2O, 1.28 % Li2O and 324.0 ppm Ta over 1.0 m were previously disclosed in a press release dated Aug. 19, 2022.

Power Metals 2022 summer drill program is for 5000 m and over 2700 m has been completed to date. This press release reports assays received to date from drill holes PWM-22-141 to 147 on the West Joe Dyke. The purpose of each drill hole was to infill on known mineralization to aid in a future resource estimate. Drill hole collar coordinates are given in Table 2.

Table 2 West Joe, Case Lake drill hole collar coordinates. NAD 83, Zone 17. Trimble R2 GPS survey with 2 cm accuracy in the horizontal.

		Northing	Bevation	Azimuth	Dip	Length
Drill Hole	Easting (m)	(m)	(m)	(°)	(°)	(m)
PWM-22-141	576293.31	5431120.57	344.53	170	-45	43.25
PWM-22-142	576291.12	5431131.34	343.70	170	-45	54
PWM-22-143	576316.26	5431108.95	344.50	170	-45	36
PWM-22-144	576314.03	5431119.73	344.50	170	-45	45
PWM-22-145	576311.20	5431132.70	343.47	170	-45	57
PWM-22-146	576308.79	5431142.21	343.51	170	-45	59.5
PWM-22-147	576308.51	5431142.47	343.53	170	-55	75

### **Quality Control**

The drill core was sampled so that 1 m of the Case Batholith tonalite host rock was sampled followed by 1 m long samples of the pegmatite dyke and 1 m of the Case Batholith. The sampling followed lithology boundaries so that only one lithology unit is within a sample, except for the < 20 cm pegmatite veins in tonalite which were merged into one sample. The drill core samples were delivered to SGS preparation lab in Cochrane by Power Metals' geologists. The core was prepared at SGS Garson and analyzed at SGS Burnaby, British Columbia which has ISO 17025 certification. Every 20 samples included one external quartz blank, one external lithium standard and one core duplicate. The ore grade Li2O% was prepared by sodium peroxide fusion with analysis by ICP-OES with a detection limit of 0.002 % Li2O. A Quality Control review of the standards, blanks and core duplicates indicated that they all passed. The ore grade Cs2O% for > 10000 ppm Cs was prepared by alkaline metal digestion with analysis by FAAS with a detection limit of 0.002 % Cs. Ore grade cesium was analyzed by SGS Lakefield, Ontario which also has ISO 17025 certification.

### 2023 Drill Program

On May 15, 2023, Power Metals commenced its 2023 field exploration program on its 100% owned Case Lake Property in northeastern Ontario. The program includes high-resolution airborne magnetic and LiDAR surveys, which will be followed by field-based prospecting and mapping programs.

### 2023 FIELD EXPLORATION HIGHLIGHTS

- High-resolution airborne magnetic survey with focus on identification of structural corridors that host Lithium-Cesium-Tantalum (LCT) pegmatites will be completed by Precision GeoSurveys Inc. by the third week of this month.
- Detailed remote sensing survey that include acquisition of high-resolution aerial imagery and LiDAR data will be completed by KBM Resources Group later this month.
- Power Metals will mobilize field exploration crew that will focus on prospecting and geological mapping in June.
- The company is fully budgeted for 15,000-meter drill program that is expected to start late in the summer.

In addition to initiation of the field exploration programs, Power Metals is actively working on desktop compilation of historical and recent exploration data to generate quality prospects and targets at the Case Lake Property. The Company is also developing an exploration strategy in collaboration with a highly experienced team that the Company is able to access through its relationship with Winsome Resources.

On June 8, 2023, Power Metals completed high-resolution airborne magnetic and LiDAR surveys on its 100% owned Case Lake Property. The two surveys were completed in May 2023 and will be followed by field-based prospecting and mapping programs that are expected to start later this month. The Company has drilled a total of 15,700 meters of core between 2017 and 2022 and is fully-funded for an upcoming 15,000-meter drill program. The Company had in excess of \$10 million in the treasury.

### HIGHLIGHTS OF THE AIRBORNE SURVEYS

- The overall magnetic map of the area indicates good magnetic contrast between different lithologies that can be used to identify cryptic lithologic contacts and structural corridors that have potential to act as traps for Lithium-Cesium-Tantalum (LCT) pegmatites (Figures 1 & 2).
- The magnetic survey shows high-resolution details of strong magnetic contrasts at or near known pegmatite deposits at Case Lake.
- The magnetic survey also shows linear structural features that enhance understanding of the geology of The Property and will contribute to identification of new targets. One of these structures occurs north of the West Joe and Main pegmatites and trends northeast for more than 2 kms.
- The magnetic survey was flown by Precision GeoSurveys Inc. over an area of 134 Km2 using 50m-line spacing for total of 2962 line kms.
- The Company is in the process of mobilizing afield exploration crew that will focus on prospecting and geological mapping.

In addition to completion of the airborne magnetic survey, Power Metals was able to acquire high resolution aerial imagery and LiDAR data in May 2023. The Company is progressing well with desktop compilation of historical and recent exploration data to generate quality targets and is fully budgeted for a 15,000-meter drill program that is expected to start late in the summer.

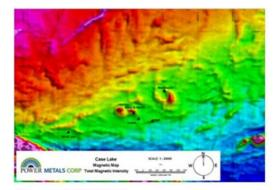


Figure 1. Total magnetic intensity map of Case Lake Property from data collected in May 2023. (CNW Group/POWER METALS CORP)




Figure 2. Magnetic map showing the first vertical derivative of Case Lake Property from data collected in May 2023. (CNW Group/POWER METALS CORP)

On September 13, 2023, Power Metals announced discovery of new pegmatites north of known pegmatite deposits at its 100% owned Case Lake Property ("The Property") in northeastern Ontario. The new pegmatites were identified during the company's ongoing 2023 field exploration program that started in summer of 2023. The 2023 field exploration program is focusing on prospecting, sampling and geological mapping of existing and new pegmatite prospective areas that were identified using compilation and interpretation of geological maps, drilling, and recently acquired high resolution magnetic and LiDAR surveys.

### KEY EXPLORATION HIGHLIGHTS

- The new pegmatite dikes occur about 1.5 km north of the Northeast dike in close proximity to Dome Nine. Field observations and assay results of samples collected in 2023 confirm presence of 10-to-15-meter wide spodumene bearing pegmatites with Lithium content as high as 1.12% Li2O (Figures 1 to 4).
- The 2023 field program confirmed presence of spodumene about 300 meters southeast of the Main Zone in the western part of the East dike (Figures 2 to 4).
- A new pegmatitic tonalite was identified approximately 1.3 km southwest of the West Joe Zone in metavolcanic units in an area where historical geological maps reported trenches with pegmatites and quartz veins that contain molybdenum (Figures 2 to 4).
- In addition to previously identified tonalitic domes that are prospective for Lithium-CesiumTantalum (LCT) pegmatites on the property, compilation of historical & recently acquired LiDAR & magnetic data identified nine pegmatite prospective new areas (Figure 5).
- These areas were identified based on presence of pegmatitic tonalites, lineaments, and their similar magnetic and LiDAR signatures compared to the signature of areas that host LCT mineralization at Case Lake.
- The Company is progressing well with the 2023 field exploration program and is prioritizing the highlighted results to generate drill ready targets. Power Metals is fully budgeted for 15,000- meter drill program that is expected to start later in the fall.

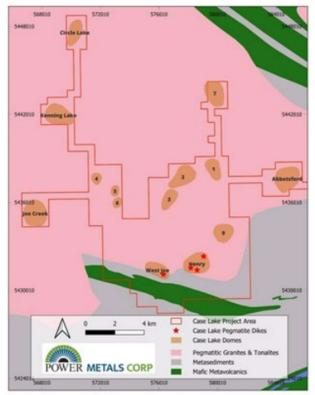


Figure 1 - Case Lake property map showing spodumene bearing LCT pegmatite dikes & regional distribution of pegmatite bearing tonalitic domes.

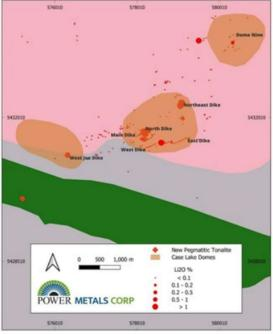


Figure 2 - Case Lake property map showing Li2O (%) in samples collected between 2017-2022 and 2023.

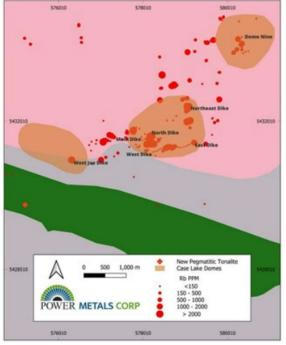


Figure 3 - Case Lake property map showing Rb (ppm) in samples collected between 2017-2022 and 2023.



Figure 4 – Outcrop photos taken during the 2023 field exploration program at Case Lake. Figure 4A to 4C show photos taken from spodumene bearing new pegmatite in Dome Nine. Figure 4D show spodumene in the western part of the East Dike. Figures 4E was taken from new pegmatitic tonalite hosted in mafic metavolcanics in the southern part of the property. Figure 4F was taken from a new pegmatite that occurs about 500 meters north of the Northeast Dike.

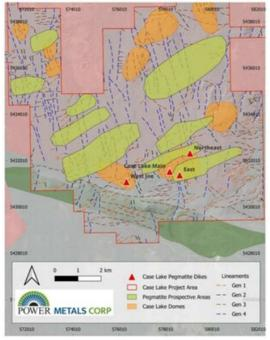


Figure 5 - Map showing distribution of tonalitic domes and newly identified pegmatite prospective areas at Case Lake property.

On October 19, 2023, Power Metals provided an update for its ongoing field exploration program at its 100% owned Case Lake Property (the "Property") in northeastern Ontario. Power Metals have been able to finalize key exploration activities that include completion of high resolution airborne magnetic and LiDAR surveys, compilation and interpretation of historic and recent exploration data, and execution of field exploration program that have identified new spodumene bearing pegmatites in the Property. The company is finalizing its 2023 field exploration program and advancing well with target generation process that will be followed with a drill program later this fall.

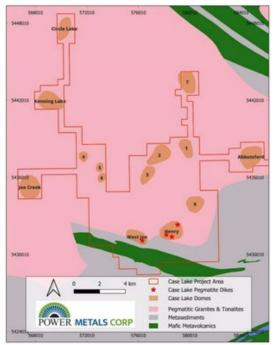


Figure 1 - Case Lake property map showing spodumene bearing LCT pegmatite dikes & regional distribution of pegmatite bearing tonalitic domes.

Power Metals is also pleased to announce that it has engaged SGS Canada to carry out metallurgical testing on Lithium – Tantalum – Cesium (LCT) pegmatite samples from the Main, North, and West Joe dikes at Case Lake. Results of the metallurgical testing will provide important information related to recovery of Lithium – Tantalum and Cesium metals and will be used in economic study Power Metals plans to complete in 2024.

### KEY EXPLORATION HIGHLIGHTS

- Power Metals continuing to progress with its 2023 field exploration program and target generation process at Case Lake.
- Prospecting and grab sampling completed in the fall of 2023 identified several new pegmatites southeast and north of new spodumene bearing pegmatites identified earlier in the summer at Dome Nine (Figures 1 & 2). Prospecting along strike in the far east of the East dike also identified new pegmatite outcrops.
- Sampling of Lithium Cesium Tantalum bearing mineralized outcrops for metallurgical testing at SGS has started at the Main and North dikes. The company plans to sample pollucite-rich sections of the West Joe dike later in the fall.

During the year ended November 30, 2023, the Company received \$1,500,000 pursuant to sale of 2% gross overriding revenue royalty.

On February 22, 2024, the Company announced that it has engaged Major Drilling to complete an exploration drill program at its 100% owned Case Lake Property in northeastern Ontario. The objective of the program is to delineate and extend Lithium – Cesium – Tantalum (LCT) mineralization at Case Lake where previous drilling campaigns completed by the Company have intersected high grade Lithium and Cesium mineralization at Case Main and West Joe deposits.

On February 29, 2024, the Company announced that it has mobilized a diamond drill rig to commence its winter 2024 exploration drill program at its 100% owned Case Lake Property in northeastern Ontario. A total of 4,000 meters of drilling is planned to delineate and extend Lithium – Cesium – Tantalum (LCT) mineralization along geological strike and down-dip of known mineralization in the Property. The Company has completed several successful drill campaigns that intersected high grade Lithium and Cesium mineralization at Case Main and West Joe deposits between 2017 and 2022.

## Paterson Lake Property

The Paterson Lake Property is located in Paterson Lake and Treelined Lake Areas, 60 km north of Kenora, Ontario. The Property is 7 x 3 km in size and consists of 106 cell claims which Power Metals have optioned from Exiro Minerals Corp. The Property has excellent year round road access.

During the year ended November 30, 2023, the Company entered into two binding purchase and sale agreements and sold the Company's Gullwing-Tot Lakes property and Paterson Lake property.

## **Gullwing-Tot Lakes**

Gullwing-Tot Lakes Property is located in Drope and Webb townships, 30 km northeast of Dryden. The Property is 10 x 1.5 km in size and consists of 112 cell claims which Power Metals have optioned from Exiro Minerals Corp. The Property has excellent year round road access.

## **Gullwing Extension Property**

On February 12, 2021, the Company entered into an agreement to acquire the Gullwing Extension Property contiguous with its 100% owned Gullwing-Tot Lakes lithium - cesium - tantalum Property, Dryden, northwestern Ontario.

The combined size of the Gullwing Extension and the Gullwing-Tot Lakes Properties is 13.5 km long by 9.0 km wide. The Gullwing Extension Property is an extension of the same mafic metavolcanic rocks that hosts Power Metals' Gullwing pegmatite and the Tot Lake pegmatite with spodumene (Li), pollucite (Cs) and Ta-oxide mineralization.

The Gullwing Extension Property consists of a total of 246 cell claims in Drope, Webb, Echo, Brownridge and Laval townships. The Property consists of two claim blocks: the North Block which consists of 112 cell claims and the South Block which consists of 134 cell claims. The Property is located 20 km northeast of Dryden and about 300 km northwest of Thunder Bay, northwestern Ontario.

### Transaction Terms

To acquire a 100% interest, Power Metals must issue 9,500,000 shares (issued) of the Company to the vendor and grant a 2% Net Smelter Royalty (NSR). The Company has the option to buy back one-half of the royalty (1% NSR) in consideration of a cash payment of \$1,000,000.

During fiscal 2023, the property was sold along with the Paterson Lake and Gullwing-Tot properties.

## Sale of Peterson Lake, Gullwing Tot and Gullwing Extension Properties

In December 2022, the Company entered into two binding purchase and sale agreements to sell the Company's Gullwing-Tot Lakes property and Paterson Lake property.

Binding Purchase and Sale Agreement with Critical Resources Limited (ASX:CRR) to sell the Company's Gullwing-Tot Lakes property.

To acquire a 100% interest in the mining claims, the total consideration to be provided to the Company from Critical Resources Limited is:

- Cash payment of \$600,000 made to the Company (received);
- Issue of \$600,000 in Critical Resources Limited's securities to the Company (12,494,339 shares received); and
- Grant the Company a 1% Gross Margin Royalty for mineral production within the mining claims acquired by Critical Resources Limited.

Binding Option Agreement with Fleur De Lys Exploration and Infini Resources Pty Ltd. ("Infini") to acquire the Paterson Lake property.

To acquire a 100% interest in the mining claims of Paterson Lake, the total consideration to be provided to the Company from Infini is:

- Cash payment of \$150,000 made to the Company within 30 days of the execution date (received);
- Cash payment of \$250,000 to the Company within 20 days following Infini's admission to the Official List of the Australian Securities Exchange ("ASX"), or prior to the expiry date, whichever comes first (received);
- Issue of \$150,000 in Infini's securities to the Company (834,975 shares received); and
- Grant the Company a 1% Gross Margin Royalty for mineral production within the mining claims acquired by Infini.

As a result, the Company reclassified the carrying values of the Gullwing-Tot Lakes property and Paterson Lake property totaling \$1,750,000 as assets held for sale resulting in write-off of exploration and evaluation assets of \$1,915,226 during the year ended November 30, 2022.

During fiscal 2023, the properties was sold.

## **Decelles and Mazerac Properties**

During the year ended November 30, 2023, the Company entered into purchase and sale agreement with Winsome Resource Limited to acquire a 100% interest in Winsome's Decelles and Mazerac projects located in Quebec. To earn the interest, the Company will issue 17,650,000 common shares of the Company. The transaction is subject to the approval of the TSX Venture exchange.

## Agreement with Sinomine Resource Group Ltd.

On December 15, 2021, the Company entered into an agreement (the "Sinomine Agreement") with Sinomine (Hong Kong) Rare Metals Resources Co Limited ("Sinomine") which provides for an equity financing and an agreement to negotiate an offtake agreement with Sinomine. As a result of the agreement, the Company issued to Sinomine 7,500,000 units at \$0.20 per unit for gross proceeds of \$1,500,000. Each unit consists of one common share of the Company and one share purchase warrant. Each warrant entitles the holder to purchase one common share for a period of three years at a price of \$0.40.

On March 16, 2022, the Company entered into the formal off-take agreement with Sinomine on all lithium, cesium and tantalum produced from the Company's Case Lake Property. Sinomine will pay the Company for all lithium and

tantalum at 95% of the market value of such resources and pay for all cesium in accordance with an agreed upon grade scale schedule established between the two parties. The agreement remains in effect for a period of three years from closing date and continues thereafter as long as Sinomine holds not less than 2.5% of the Company's shares on a nondiluted basis. Sinomine is also provided with an option to participate in future financings and share issuances to retain its minimum 2.5% share holdings. In the event of default under the agreement by either party, such party will be liable a total of \$8,000,000.

On December 2, 2022, the Company announced that Winsome Resource Limited acquired shares in the Company currently owned by Sinomine. Winsome has also agreed to acquire Sinomine's offtake rights for the lithium, cesium and tantalum from the highly prospective Case Lake Project as a response to the Canadian Government forcing the divestment of Chinese companies in critical mineral companies.

Under the terms of the agreement, for a total cash consideration of CAD\$2,000,000 (AUD\$2,120,000) (CAD \$0.27 per share of the Company) Winsome acquired Sinomine's total interests in the Company and the Case Lake Project, including:

- 7,500,000 common shares; and
- 7,500,000 share purchase warrants, which can be converted into shares on a one-for-one basis at \$0.40 per share, expiring on March 16, 2025.

Winsome has also agreed to assume all of Sinomine's rights and obligations under the offtake agreement.

# Liquidity and Going Concern

The Company has financed its operations to date primarily through the issuance of common stock. The Company continues to seek capital through various means including the issuance of equity.

The financial statements are prepared on a going concern basis which assumes that the Company will be able to realize its assets and discharge its liabilities in the normal course of business for the foreseeable future.

As at November 30, 2023, the Company had an accumulated deficit of \$38,347,871 (2022 - \$36,954,148). In addition, the Company has not generated revenues from operations. These circumstances lend substantial doubt as to the ability of the Company to meet its obligations as they come due, and accordingly, the appropriateness of the use of accounting principles applicable to a going concern.

Although the financial statements have been prepared using with IFRS accounting standards ("IFRS") as issued by the International Accounting Standards Board ("IASB") applicable to a going concern, the above noted conditions raise significant doubt regarding the Company's ability to continue as a going concern.

In order to continue as a going concern and to meet its corporate objectives, the Company will require additional financing through debt or equity issuances or other available means. Although the Company has been successful in the past in obtaining financing, there is no assurance that it will be able to obtain adequate financing in the future or that such financing will be on terms advantageous to the Company.

The Company has a working capital of \$4,259,000 at November 30, 2023 compared to working capital of \$1,694,198 to November 30, 2022.

Net cash used in operating activities for the year ended November 30, 2023 was \$1,789,743 compared to \$1,096,774 in the year ended November 30, 2022 and consists primarily of the operating loss adjusted for changes in non-cash working capital items (see "Results of Operations" for information on operating loss differences for both years).

Net cash provided by investing activities for the year ended November 30, 2023 was \$1,485,296 compared to \$1,269,659 cash used in the year ended November 30, 2022 due to \$1,000,000 received from sale of properties, \$1,500,000 received from the sale of a mineral property royalty, offset by expenditures on exploration properties.

Net cash provided by financing activities for the year ended November 30, 2023 was \$6,528,965 compared to \$2,980,200 for the year ended November 30, 2022, as a result of proceeds from a private placement and options exercised.

## **Share Capital & Reserves**

During the period from December 1, 2022 to March 25, 2024, the Company:

- i) issued 2,900,000 common shares upon exercise of options for gross proceeds of \$512,000 and accordingly, the Company reallocated \$428,241 of its share-based payment reserve to share capital.
- ii) closed a brokered private placement of 11,325,000 flow-through shares at \$0.57 per flow-through share for gross proceeds of \$6,455,250. The flow-through shares were valued at \$3,454,125 and \$3,001,125 was allocated to flow-through premium. The Company paid \$230,285 in finder's fees and issued 226,500 broker warrants valued at \$21,915. Each broker warrant entitles the holder to purchase one common share at a price of \$0.40 until September 27, 2024. During the year ended November 30, 2023, the Company spent \$962,426 on eligible exploration and recorded a \$447,444 Flow-through recovery.

## **Results of Operations**

### Year ended November 30, 2023 and 2022

During the year ended November 30, 2023, the Company recorded a loss and comprehensive loss of \$2,305,608 (2022 – \$3,336,263). Significant expenses during the year ended November 30, 2023 include the following:

- Consulting of \$357,786 (2022 \$105,432) increased due to increased activities during the current year.
- Management fees of \$449,265 (2022 \$284,993) increased due to increased compensation for the chairman and CFO during the current year.
- Marketing, promotion and communication of \$168,159 (2022 \$313,524) decreased due to the Company's efforts to enhance awareness of progress on the projects in prior year.
- Office and miscellaneous expense of \$160,853 (2022 \$42,208) increased due to increase in rent expense for the year.
- Travel of \$172,894 (2022 \$78,688) increased due to more trips taken in the current year.
- Professional fees of \$158,321 (2022 \$127,540) increased due to higher legal fees in the current year.
- Share-based compensation of \$986,569 (2022 \$503,211) increased due to options granted in the current year.
- Flow-through premium recovery of \$447,444 (2022 \$Nil) increased due to flow-through shares issued in the year end and eligible exploration expenses incurred in the current year whereas there was no flow-through financing in the prior year.
- Interest income of \$126,624 (2022 \$Nil) increased due to interest earned from GICs in the current year.
- Unrealized loss on marketable securities of \$318,654 (2022 \$Nil) increased due to market value fluctuation in marketable securities received for assets held for sale in the current year.

## **Selected Annual Information**

The following table provides a brief summary of the Company's financial operations. For more detailed information, refer to the financial statements.

	Year Ended November 30, 2023	Year Ended November 30, 2022	Year Ended November 30, 2021
Interest income	126,624	-	-
Net loss	(2,305,608)	(3,336,263)	(1,226,951)
Basic and diluted loss per share	(0.02)	(0.03)	(0.01)
Total assets	13,164,119	8,338,965	8,352,545
Cash dividends	-	-	-

## **Selected Quarterly Information**

The following selected financial data has been prepared in accordance with IFRS and should be read in conjunction with the Company's audited financial statements. All dollar amounts are in Canadian dollars.

		xploration and luations assets	Interest Income	Income	Basic and Diluted Loss/Share
November 30, 2023	€va	5,314,756 \$	66,065 \$	(Loss) (20,120) \$	(0.00)
	<b>\$</b>	, ,			
August 31, 2023	\$	4,619,193 \$	60,559 \$	(1,515,996) \$	(0.01)
May 31, 2023	\$	4,415,496 \$	- \$	(475,438) \$	(0.00)
February 28, 2023	\$	5,690,510 \$	- \$	(294,054) \$	(0.00)
November 30, 2022	\$	5,654,769 \$	- \$	(2,336,345) \$	(0.02)
August 31, 2022	\$	8,999,890 \$	- \$	(227,651) \$	(0.00)
May 31, 2022	\$	8,291,524 \$	- \$	(731,482) \$	(0.01)
February 28, 2022	\$	8,274,114 \$	- \$	(40,785) \$	(0.00)

During the three months ended November 30, 2023, the Company incurred a loss of \$20,120, which was primarily attributable to management fees of \$119,422, consulting fees of \$25,764, travel of \$15,962 and unrealized loss on marketable securities of \$146,266, offset by flow-through premium recovery of \$258,249.

During the three months ended August 31, 2023, the Company incurred a loss of \$1,515,996, which was primarily attributable to management fees of \$117,641, consulting fees of \$182,607, professional fees of \$167,502, travel of \$81,985, share-based compensation of \$986,569 and unrealized loss on marketable securities of \$15,647.

During the three months ended May 31, 2023, the Company incurred a loss of \$475,438, which was primarily attributable to management fees of \$122,864, professional fees of \$31,554, filing fees of \$65,356 and unrealized loss on marketable securities of \$127,526.

During the three months ended February 28, 2023, the Company incurred a loss of \$294,054, which was primarily attributable to management fees of \$89,338, professional fees of \$36,208, travel of \$36,997 and unrealized loss on marketable securities of \$29,215.

During the three months ended November 30, 2022, the Company incurred a loss of \$2,336,345 which was primarily attributable to write-off of exploration properties of \$1,915,226 and marketing, promotion and communication of \$185,080.

During the three months ended August 31, 2022, the Company incurred a loss of \$227,651 which was primarily attributable to management fee of \$73,687, marketing and promotion of \$21,849, professional fees of \$30,745 and travel of \$22,840.

During the three months ended May 31, 2022, the Company incurred a loss of \$731,482 which was primarily attributable to management fee of \$69,620, marketing and promotion of \$102,215, share-based compensation of \$503,211 and travel of \$15,082.

During the three months ended February 28, 2022, the Company incurred a loss of \$40,785 which was primarily attributable to management fee of \$65,925, professional fees of \$22,958, loss on settlement of debt of \$153,804 and write-off of accounts payable and accrued liabilities of \$260,744.

## **Financial Instruments and Risk**

### Fair values

Financial instruments measured at fair value are classified into one of three levels in the fair value hierarchy based on the degree to which the inputs used to determine the fair value are observable. The three levels of the fair value hierarchy are:

- Level 1 quoted prices (unadjusted) in active markets for identical assets or liabilities;
- Level 2 inputs other than quoted prices included in Level 1 that are observable for the asset or liability, either directly or indirectly; and
- Level 3 inputs for the asset or liability that are not based on observable market data (unobservable inputs).

The carrying value of its financial assets and liabilities approximates their fair value as at November 30, 2023 due to their short term maturity except for investments in marketable securities which are carried at fair value and measured at Level 1 inputs for the public Company shares and level 2 for the shares held in th of the fair value hierarchy. The Company's risk exposures and the impact on the Company's financial instruments are summarized below:

### Credit risk

Credit risk is the risk that one party to a financial instrument will fail to discharge an obligation and cause the other party to incur a financial loss. The Company's exposure to credit risk is in its cash and receivables. Cash is held with major banks in Canada, which are high credit quality financial institutions as determined by rating agencies. As at November 30, 2023, the Company had \$119,801 (2022 - \$47,031) receivable from government authorities in Canada. The Company believes it has no significant credit risk.

### Liquidity risk

The Company's approach to managing liquidity risk is to ensure that it will have sufficient liquidity to meet liabilities when due. As at November 30, 2023, the Company had a cash and cash equivalents balance of 6,851,501 (2022 – 626,983) to settle current liabilities of 3,420,363 (2022 – 804,010). All of the Company's financial liabilities have contractual maturities of 30 days or due on demand and are subject to normal trade terms.

### Market risk

Market risk is the risk of loss that may arise from changes in market factors such as interest rates, foreign exchange rates, and commodity and equity prices.

(a) Interest rate risk

The Company has cash and cash equivalents balances and interest-bearing debt. The Company is satisfied with the credit ratings of its banks. Due to the short-term nature of the Company's financial instruments, fluctuations in market rates do not have a significant impact on estimated fair values as of November 30, 2023.

(b) Foreign currency risk

As at November 30, 2023, the Company has a minimal balance of cash in US dollar and does not believe that the foreign currency risk related to the balance is significant. The Company is exposed to the risk that the fair value or future cash flows of investments denominated in other currencies will fluctuate due to changes in exchange rates. When the value of the Canadian dollar falls in relation to foreign currencies, then the value of foreign investments rise. When the value of the Canadian dollar rises, the value of foreign investments fall.

### Price risk

The Company is exposed to price risk with respect to commodity and equity prices. Equity price risk is defined as the potential adverse impact on the Company's earnings due to movements in individual equity prices or general movements in the level of the stock market. Commodity price risk is defined as the potential adverse impact on earnings and economic value due to commodity price movements and volatilities. The Company closely monitors commodity prices of gold and other precious and base metals, individual equity movements, and the stock market to determine the appropriate course of action to be taken by the Company. Fluctuations may be significant. Much of this is out of the control of management and will be dealt with based on circumstances at any given time.

## **Related Party Balances and Transactions**

Transactions with related parties and key management personnel are as follows:

	Nature of transactions	November 30, 2023	November 30, 2022
Key management personnel:			
Chairman and Director	Management fees	\$ 307,265	\$ 196,993
Chairman and Director	Share-based compensation	118,388	101,349
Chairman and Director	Rent (included within office ar miscellaneous)		31,246
A company controlled by former CEO	Consulting fees	120,000	-
CEO	Share-based compensation	147,985	-
A company controlled by CFO and Director	Management fees	142,000	88,000
A company controlled by CFO and Director	Professional fees	69,500	43,550
A company controlled by CFO and Director	Share-based compensation	78,925	50,674
Former VP Exploration and a company controlled by	-		
former VP Exploration	Geological and consulting (i)	91,095	413,972
A company controlled by VP Exploration	Consulting fee (i)	112,000	-
A company controlled by VP Exploration	Share-based compensation	147,985	-
Directors	Consulting fee	10,000	-
Directors	Share-based compensation	59,194	50,674
Total		\$ 1,478,245	\$ 976,458

i) Capitalized in exploration and evaluation assets.

During the year ended November 30, 2022, the Company received a non-interest bearing loan of \$65,000 with nospecific terms of repayment from a director of the Company. The loan was repaid by issuance of shares 325,000 common shares at a price of \$0.28 per common share during the year ended November 30, 2023.

The amounts due to other related parties and key management personnel included in accounts payable and accrued liabilities are as follows:

	No	vember 30, 2023	No	vember 30, 2022
Due to a company controlled by the CFO and Director A company controlled by former CEO A company controlled by VP Exploration Due to former VP Exploration and a company controlled by former VP Exploration	\$	18,400 15,750 22,892 6,882	\$	78,751
	\$	63,924	\$	94,218

The amounts due to related parties are unsecured non-interest bearing and are due on demand.

The amounts advanced to key management personnel included in prepaids are as follows:

	No	ovember 30, 2023	No	ovember 30, 2022
Advances to the Chairman and Director Advances to a company controlled by the CFO and Director Advances to former VP Exploration and a company controlled by former VP Exploration	\$	69,549 14,860 -	\$	49,804
	\$	84,409	\$	84,804

During the year ended November 30, 2023, the Company issued 1,744,580 common shares of the Company at a price of \$0.28 per common shares to two non-arm's length creditors to settle an aggregate total of \$348,916 in accounts payable and loans payable resulting in a loss of \$139,566 on the settlement of debt. In addition, the Company wrote off accounts payable and accrued liabilities of \$262,829 as the non-arm's length creditors have agreed to forgive the amounts owing.

## **Off-Balance Sheet Arrangements**

The Company has not engaged in any off-balance sheet arrangements such as obligations under guarantee contracts, a retained or contingent interest in assets transferred to an unconsolidated entity, any obligation under derivative instruments or any obligation under a material variable interest in an unconsolidated entity that provides financing, liquidity, market risk or credit risk support to the Company or engages in leasing or hedging services with the Company.

## **Capital Management**

The Company's objective when managing capital is to safeguard the entity's ability to continue as a going concern.

In the management of capital, the Company monitors its adjusted capital which comprises all components of equity (i.e. share capital, reserves and deficit).

The Company sets the amount of capital in proportion to risk. The Company manages the capital structure and makes adjustments to it in the light of changes in economic conditions and the risk characteristics of the underlying assets. In order to maintain or adjust the capital structure, the Company may issue common shares through private placements. The Company is not exposed to any externally imposed capital requirements.

No changes were made to capital management during the year ended November 30, 2023.

### **Changes in Management**

On March 30, 2023, the Company appointed Mr. Gerry Brockelsby as CEO to replace Mr. Johnathan More who will continue as the Company's Chairman to the Board.

On April 20, 2023, the Company appointed Mr. Amanuel Bein as Vice President of Exploration.

On February 13, 2024, the Company appointed Mr. Haydn Daxter as CEO to replace Mr. Gerry Brockelsby.

### New Or Revised Standards and Amendments To Existing Standards Not Yet Effective

Please refer to the audited financial statements for the year ended November 30, 2023 on www.sedarplus.ca.

## **Critical Accounting Estimates and judgements**

The Company's significant accounting policies are summarized in Note 3 of its consolidated financial statements for the year ended November 30, 2023. The preparation of the consolidated financial statements in accordance with IFRS requires management to select accounting policies and make estimates and judgments that may have a significant impact on the financial statements.

The Company regularly reviews its judgements and estimates; however, actual amounts could differ and, accordingly, materially affect the results of operations. Outstanding Share Data

As at March 25, 2024, the Company had the following securities issued and outstanding:

	Number	Exercise Price	Expiry Date
Common Shares	147,258,010		
Options			
Options	2,876,045	\$0.30	August 23, 2025
	900,000	\$0.22	August 18, 2025
	2,000,000	\$0.22	March 24, 2027
	300,000	\$0.20	May 30, 2027
	5,000,000	\$0.255	June 15, 2028
	3,000,000	\$0.27	February 12, 2029
	14,076,045		
Warrants			
	226,500	\$0.40	September 27, 2024
	7,500,000	\$0.40	January 20, 2025
	177,975	\$0.40	February 14, 2025
	7,500,000	\$0.40	March 16, 2025
	15,404,475		
Total diluted at March 25, 2024	176,738,530		